## Broadband Consultation Prep Workshop

State of Nevada

DHS Office of Emergency Communications

August 21, 2014



#### I. OEC Background and Public Safety Broadband Overview

- I. OEC Technical Assistance
- II. Nationwide Public Safety Broadband Network (NPSBN) & FirstNet
- III. State and Local Implementation Grant Program (SLIGP)

#### II. Establishing Coverage Objectives

- I. State Overview
- II. Review OEC Baseline
- III. Tailoring based on State's Needs

#### **III. Identifying Users**

- I. Eligible Users
- II. User Identification
- III. Data Collection Tools



## Acronym List

RR	i Rir	ff i
		R R ff I
	r r i	R R ff
	rr	ff
R	R	fff ff
1	r ffl	R R ff
R	R r	R R R ff R
R	R I	R R ff ir
	r l i	R Ri I
	ri ff	ı
	ff	R r R
R	r i R	R r R
		R R ff
		R r R
		i
	ff	R r R
		r
R	R	R R



## **OEC Background**



## Office of Emergency Communications

Mission: OEC leads the coordination of interoperable emergency communications at the Federal, State, local, and tribal levels and supports national security/emergency preparedness communications.

- OEC expanded in Nov 2012 to include several National Communications System (NCS) functions.
- OEC now includes:
  - Architecture and Advanced Technology Branch
  - Communications Portfolio Management Branch
  - Policy and Planning Branch
  - Public Safety and National Security/Emergency Preparedness Partnerships Branch
  - Regional Coordination Branch
  - Technical Assistance Branch





## Approaches to OEC TA

State-Requested TA

Supports State/local interoperable communication needs in multiple areas

 For example, operations, training, exercises, governance and SOPs; engineering; CASM

Supports State/local emergency communications strategies: SOP; guidelines; TICPs; SCIPs Furthers goals and objectives of NECP Submitted via SWICs

National Priority TA Offerings


Vary year to year Special TA focused on specific capability or stakeholder group, for example, NPSBN/FirstNet, Tribal Nation outreach

Automated Tools (<u>www.publicsafetytools.info</u>)

Specially designed web-based tools assist stakeholder/agencies with ongoing emergency communications needs

Features OEC-developed tools and stakeholder inputs





## Public Safety Tools Website

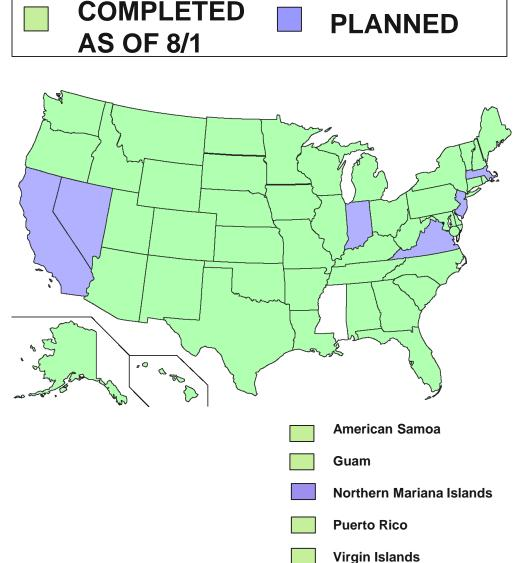




## OEC Consultation Prep Workshop

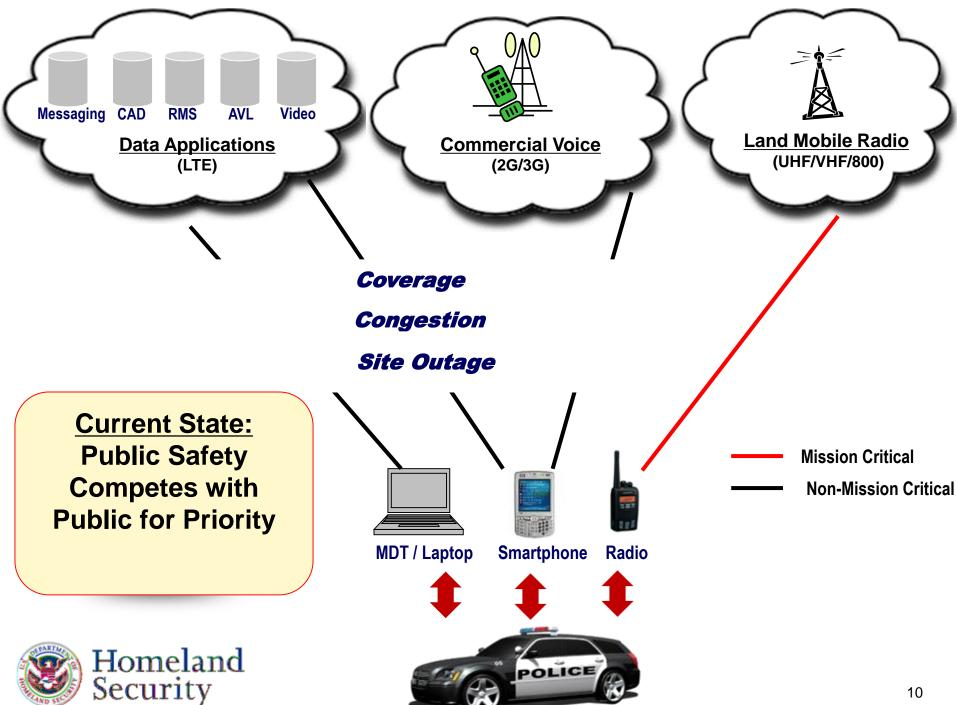
- On-Site workshop focuses on preparing States for the consultation process with FirstNet
- Half day meeting is divided into two components:
  - Broadband 101
  - Coverage / Users
- OEC provides various GIS datasets to assist discussion on public safety operational coverage needs
- User Information is compiled from FEMA, Department of Justice, CASM and commercial databases

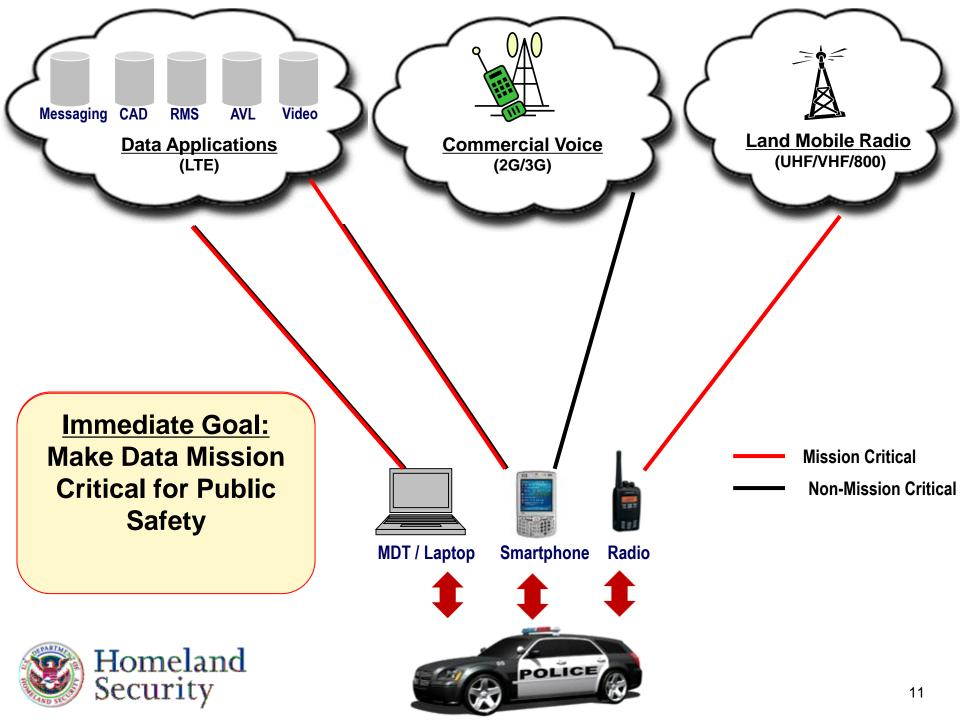


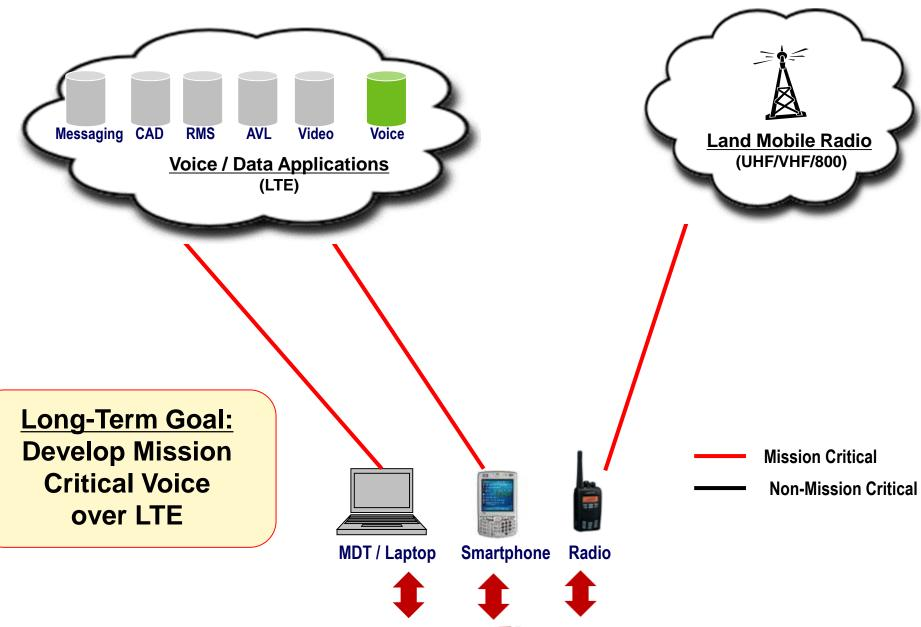


## **Broadband Overview**





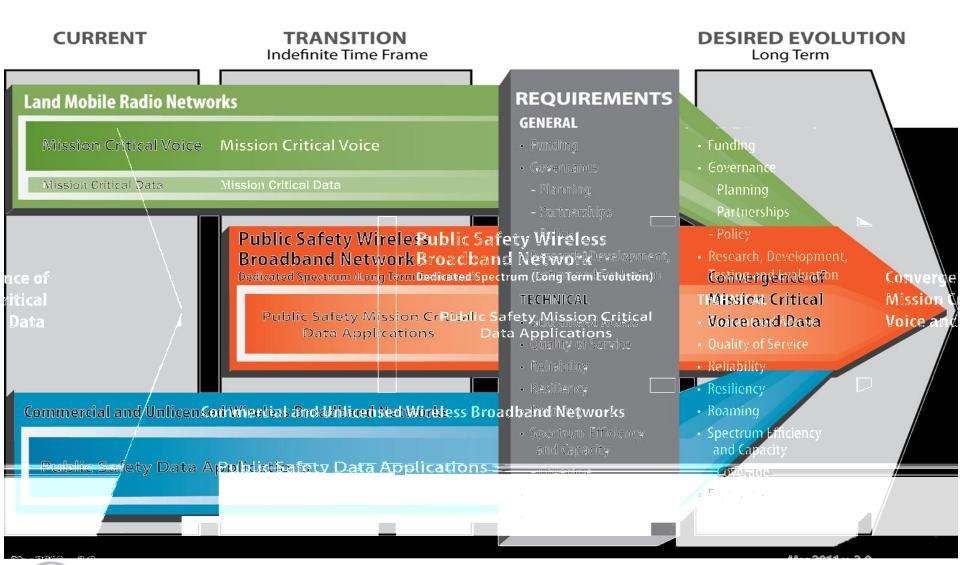








## Planning for Convergence





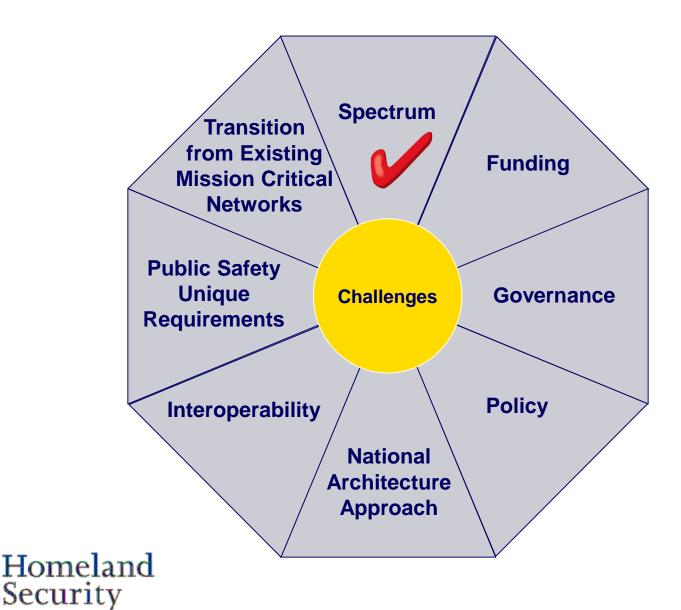
## The Proposed Solution

- Create next generation nationwide public safety wireless network
- Provide high data rates ("broadband") to enable advanced applications
- Use industry standards to enable interoperability for public safety
- Adopt fourth generation ("4G") cellular technology to leverage fast pace of commercial development
- Leverage commercial equipment economies of scale while maintaining public safety unique requirements

Nationwide Public Safety Broadband Network (NPSBN) deploying Long Term Evolution (LTE)



## Key Challenges to Address



# Long Term Evolution (LTE) Technical Highlights



## LTE Technical Highlights

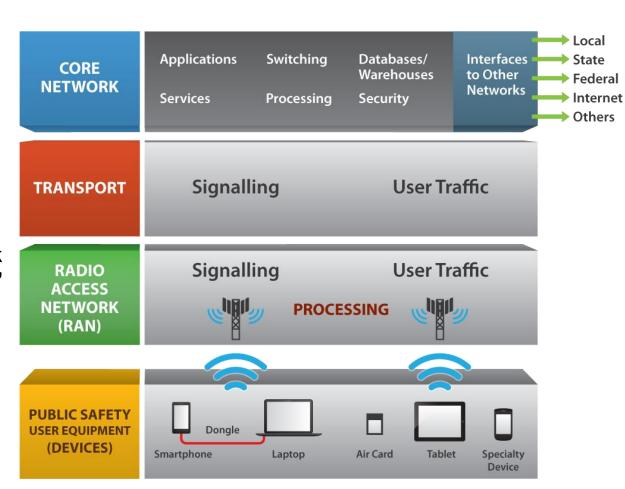
- Considered to be one of the 4G standards (Wi-Max and HSPA+)
- Cellular standard that was designed for data first and not voice Inclusion of LTE standardized voice is a work in progress
- All-IP (Internet Protocol) architecture designed for low latency
- Potential for economies of scale by leveraging commercial market
- Inter-network mobility and interoperability with commercial carriers
- Flexible channel bandwidths of 1.4, 3, 5, 10, 15 and 20 MHz
- High user data rates to support new applications
- Security and authentication mechanisms
- Priority and Quality of Service mechanisms
- Modern antenna techniques to support improved performance





## Basic LTE Network Components

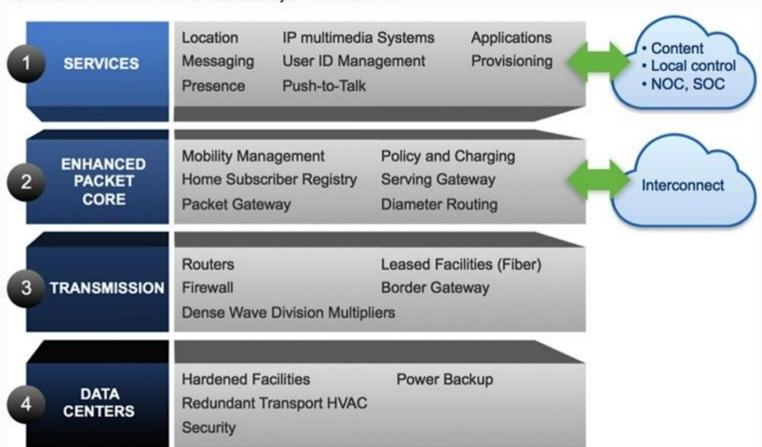
- At a very high level, the network has 4 basic Components:
  - 1. Core Network Evolved Packet Core (EPC) or "Core"
  - 2. Transport "Backhaul"
  - Radio Access Network (RAN) or "Radio Sites"
  - 4. User Equipment (UE) or "User Device"





#### Core Network

FirstNet is responsible for building the enhanced packet core network, a key component for ensuring that users have a single interoperable platform nationwide. The core network has six primary functions: it switches data, processes and reformats information, stores and maintains data and keeps it secure. Applications and services and operational and business support systems also reside in the core network. The core will interface with other state, local and federal networks, including 911 and the Internet. Essentially, the core serves as a giant umbrella covering all of the United States including the territories and the District of Columbia. The core is connected to radio access networks in each state via the backhaul layer of the network.





## Radio Access Network (RAN)

The RAN portion of the network consists of the radio base station infrastructure that connects to user devices. RAN includes cell towers as well as mobile hotspots embedded in vehicles that backhaul to the core network over satellite or other types of wireless infrastructure. Comprehensive RAN planning is required to optimize coverage, capacity and performance for a nationwide network. Initial modeling has shown that tens of thousands of radio base stations are needed to cover at \$1.50 per stations are needed to cover at \$1.50 per stations. niperterf brune population afforme frauditairhighway system; explication coverage arone won (Sanice roll pouls safety. State by state, FirstNet needs to understand public safety coverage needs. **Public Safety Factors**  Jurisdictional boundaries Rural and unpaved roads Population scarcity Natural disasters Critical infrastructure 📜 🙀 ugai lands Incident data... Parks and open space Underserved areas · Utility infrastructure During consultation, FirstNet will work with the states to determine the coverage expectations and priorities that must be included in the RAN deployment plan to enable public safety to meet its mission, no matter where it takes them.



## **Device Considerations**

## FirstNet will work with the vendor community on portable devices and in-vehicle routers

	Portables	In-Vehicle Routers	Specialized	Accessories	
Device Types					
Category Driver Build out to gain economies of scale			Special operational needs	Unique uses	
Function	• Smartphone • Tablets • Modems • Routers • Hotspots • Consoles • Portable repeaters • Rovers			<ul><li>Ruggedized cases</li><li>Battery packs</li><li>Chargers, mics.</li></ul>	
Connectivity	LTE, CDMA, HSPA LMR/ P25 Wi-Fi, Bluetooth Direct mode	• LTE, CDMA, HSPA • Wi-Fi • Ethernet • USB	<ul> <li>LTE, CDMA, HSPA</li> <li>LMR/ P25</li> <li>Satellite repeaters</li> <li>Location services</li> </ul>	Bluetooth     USB     WiFi	
Location Enabled	Yes	Yes	Some	n/a	
Band 14 Support	2014	2013/2014	2015+	n/a	



## 700 MHz Band Allocation

- Public Safety's Broadband allocation is Band Class 14
   FirstNet is the license holder for that spectrum
- Major carriers operate in Bands 12, 13 and 17 and bands outside of 700 MHz

Today's commercial devices won't operate in Band Class 14 Public Safety's allocation is comparable to commercial carriers LTE nationwide deployments

	Band 12					Band 12		MANAGEMENT AND A									
	Ban	d 17				Ban	d 17	Band 1	3	Band	14		Ban	d 13	Band	114	
	ğ	017	216	22	822	ž.	740	746		82 52		92	377	Name and the same	88 E	2	<b>5</b> 6
					11 11 11												
T-Mobile	AT&T Rural Carriers	AT&T	AT&T	AT &T	T-Mobile	AT&T Rural Carriers	AT&T	Verizon		Broadband		Narrowband	Verizon		Broadband		Narrowband
6 MHz	6 MHz	6 MHz	6 MHz	6 MHz	6 MHz	6 MHz	6 MHz	11 MH	z	10 M	Hz	6 MHz	11 N	ИHz	10 M	Hz	6 MHz
A	В	С	D	E	A	В	С	C A		Pu	ublic Safe	ty B		: 4	Pi	ublic Safe	ety
CH 52	CH 53	CH 54	CH 55	CH 56	CH 57	CH 58	CH 59	CH 60	CH 61	CH 62	CH 63	CH 64	CH 65	CH 66	CH 67	CH 68	CH 69
										Do	wnl	ink	Guai Bar	1000	U	<b>Jpli</b> r	nk



## **Defining Mission Critical Voice**

NPSTC produced a 7 page document defining mission critical voice

http://www.npstc.org/broadband.jsp

Requirements identified the following:

**Direct or Talk Around Mode (off network communications)** 

Push-to-Talk (PTT) w/ low latency

Full Duplex Voice (commercial/PSTN calls)

**Group Call (one to many)** 

**Talker Identification** 

**Emergency Alerting (highest level of priority)** 

**Audio Quality** 



- Definition being used as a reference for standards developments
- No standardized solutions exist today that can meet all of these requirements



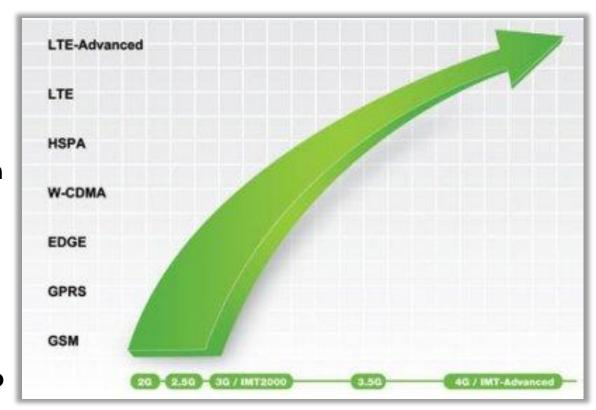
## Voice Summary

Voice Category	Status	
VoIP	Demonstrated in several applications	
LTE Voice Standard	VoLTE preferred solution; just being implemented by some carriers	
Non-mission critical PTT	Standard and proprietary options available	
Mission critical PTT	Standardized approach being worked on within current standards developments	
Direct mode	Also being worked on within standards efforts; includes peer-to-peer data as well	



## **Evolution of Cellular Standards**

- LTE is a global standard developed by 3GPP (3<sup>rd</sup> Generation Partnership Program)
- Roadmap for future growth of the technology into LTE Advanced
- Future releases will include public safety requirements
- All US carriers migrating to a single standard for the first time













## FirstNet and the Nationwide Public Safety Broadband Network





#### Creation of FirstNet

#### Middle Class Tax Relief and Job Creation Act of 2012

- Public Safety Priority: Passage of legislation to reallocate spectrum was top legislative priority of every public safety association in the United States
- **D Block:** D Block 700 MHz spectrum was reallocated to public safety
- FirstNet: Law created First Responder Network, an independent authority under NTIA / Dept. of Commerce
- Nationwide Approach: License for public safety broadband given to "FirstNet"
- FirstNet Funding: FirstNet provided \$2 billion upfront and a total of up to \$7 billion for network construction
- State Planning Funds: Up to \$135 million State and Local Implementation Grant program (SLIGP) is provided by the NTIA to help State planning efforts in support of FirstNet consultation
- Opt In/Out Provision: States have the opportunity to opt-out of the nationwide build-out and develop its own interoperable system with FCC approval



## Network Funding

- Planning and Implementation funding is provided through the spectrum auctions
- Funds are available until Sept. 30, 2022; revert to the Treasury for deficit reduction after
- By law, the network is to be self sustaining upon expending \$7 Billion

Phase Funds		Purpose			
	\$135 Million	Grants to assist States/Territories with planning & implementation. Requires 20% match			
Planning	\$7 Billion	\$2 Billion provided up front to start planning, designing and early implementation			
Implementation		Remaining \$5 Billion to be provided from spectrum auctions; used to complete network build out			
		<b>Network User Fee:</b> Fee from each entity including public safety or secondary user that uses the Network			
Sustainment	Ongoing	Lease Fee for Network Capacity: Fee for agreement between the FirstNet and secondary user to permit secondary access			
		Lease Fee for Network Equipment/Infrastructure: Fee for entity that seeks access or use of antennas, towers, etc. constructed or owned by FirstNet			



## FCC Spectrum Auctions

- Planning and Implementation funding is provided through the spectrum auctions
- Funds are available until Sept. 30, 2022; revert to the Treasury for deficit reduction after
- By law, the network is to be self sustaining upon expending \$7 Billion

Auction Funding		Spectrum Auction Details				
H Block	\$1.56 Billion	<ul> <li>Auction Completed in February 2014</li> <li>Dish Network was the successful bidder for all 176 licenses</li> </ul>				
AWS	\$10.6 Billion +	<ul> <li>Auction to begin in November 2014</li> <li>Bidding Threshold set at \$10. 6 Billion</li> </ul>				
Broadcast Television	TBD	<ul> <li>Auction is expected to begin in 2015</li> <li>Auction rules and timelines are currently being developed by the FCC</li> </ul>				



## FirstNet Strategic Roadmap

#### March 11, 2014 Strategic Roadmap Approved

 Focuses on several milestones required for the development of a definitive business plan

#### 2014 Roadmap Milestones

- Initiate public notice and comment on certain program procedures, policies, and statutory interpretations;
- Release draft requests for comprehensive network proposals for offeror comments;
- Release draft requests for certain network equipment and services proposals for offeror comments; and
- Begin formal state consultations.



## Responsibilities of FirstNet by Law

#### Consultation

Consult with Federal, State, local and Tribal public safety entities, NIST, FCC and the PSAC

#### Management

Select a program manager, consultants and other committees

#### **Standards**

Ensure nationwide standards for use and represent public safety on standards bodies

#### **Certified Equipment List**

Ensure the development of a list of certified devices and components

#### **RFPs**

Issue RFPs for the purposes of building, operating, and maintaining the network

#### **Commercial Infrastructure**

Leverage existing commercial wireless infrastructure to speed deployment of the network

#### **Contracts**

Manage and oversee the implementation and execution of contracts or agreements with non-Federal entities

#### Cybersecurity

Ensure the safety, security and resiliency of the network to protect against cyberattacks

#### **PSAPs**

Promote integration of the network with PSAPs or their equivalents

#### Rural

Implement deployment phases with substantial rural coverage milestones

#### **Prohibition on Consumer Service**

FirstNet CANNOT offer, provide, or market commercial telecommunications or information services directly to consumers



## First Responder Network Authority





Samuel (Sam) Ginn, Chair Sue Swenson, Vice Chair Barry Boniface Tim Bryan

Sylvia Mathews Burwell (OMB)

Charles (Chuck) Dowd\*
F. Craig Farrill
Paul Fitzgerald\*

Eric Holder (U.S. Attorney General)

Jeff Johnson\*

Jeh Johnson (DHS)

Kevin McGinnis\*

Ed Reynolds Teri Takai Wellington Webb

\* Represents Public Safety



#### Deputy General Manager | User Advocacy TJ KENNEDY

Government Affairs (Ed Parkinson)
Communications (Corey Ray)
Outreach (Amanda Hilliard)
Product Management
Offering and Pricing
Project Management
State Consultation (David Buchanan)
State Plans (Richard Reed)
Strategy and Business Planning

#### FIRSTNET OFFICES AND DIVISIONS

#### Chief Administrative Officer FRANK FREEMAN

Human Resources (Jamesa
Moone)
Recruitment & Staffing
Payroll & Benefits
Workforce Development
Facilities Management
Emergency & COOP
Operations Support
Records Management & Training

STREET, STREET,

#### Chief Financial Officer RANDY LYON

Deputy CFO (David Socolof)
Budget and Finance
Budget Operations & Controls
(Alice Suh)
Finance & Accounting
Strategic Fin. Planning (John
Quinlan)
Performance Measurement &
Risk Management (Lea-Ann
Bigelow)

#### Office of Chief Counsel STUART KUPINSKY

Board Secretary (Uzoma Onyeije)
Commercial Division
Compliance Division
Regulatory Division
NEPA (Genevieve Walker)
Regulatory Affairs
Spectrum Management (Lance
Johnson)

#### Chief Information Officer Jim Guinn

IT Services
Office Systems and Applications
IT Network Security
ERP

#### Chief Technical Officer JEFF BRATCHER (Acting Deputy)

#### Applications

CORE Network and Service
Platform
Deployable Systems
Quality / Tech Performance
Device DevelopmentStandards
RAN Planning & Engineering
Standards & Research &
Development
Technical Project Management
Technical Support to State Plans

## FIRSTNET REGIONAL STRUCTURE

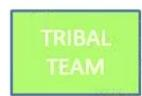
#### The FirstNet operational outreach model aligns with 10 FEMA regions.



10 Regional Teams
Work through the State POCs
Reach into cities and other localities
Current Focus: State consultation
Future Focus:

- Solution sales
- Support
- Account Management
- Outreach
- Education and training

FEDERAL TEAM



2 Nationwide Teams
Gather input and requirements
Serve users



## Public Safety Advisory Committee (PSAC)

- The PSAC was created by law to provide input and guidance to FirstNet
- It consists of 41 member representing public safety organizations
- The PSAC has a 5 member Exec. Committee:

Harlin McEwen, Chair (IACP)

**Bill McCammon, Vice Chair (Metro Fire Chiefs)** 

Paul Patrick, Vice Chair (NASEMSO)

**Heather Hogsett, Vice Chair (NGA)** 

Tom Sorley, Vice Chair (USCM)

Current PSAC initiatives for FirstNet

**Defining requirements that meet Public Safety Grade** 

• Coverage, Reliability, Resiliency, Emergency communications, Group communications

Developing over the horizon/human factors

Use cases by entity/discipline

**Identity management** 



## FirstNet 3-in-1 Approach

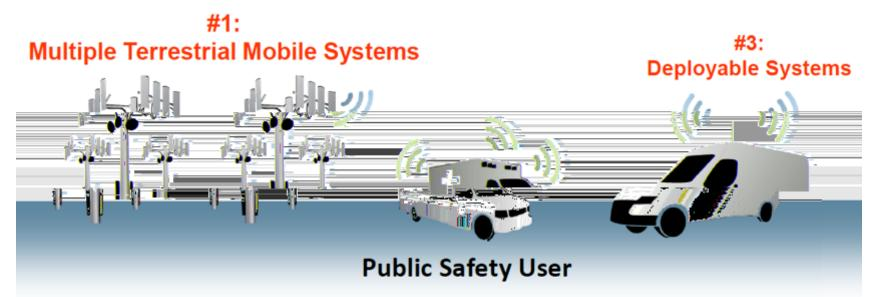
#### **COVERAGE**

Diverse Coverage Architecture: considering a "3-in-1" Approach: Terrestrial + Satellite + Deployable



#2: Mobile Satellite Systems





## FirstNet Will Support





#### Communication

- Video
- Voice (non-mission critical)
- Messaging
- SMS/Text
- Data (Internet)



#### **Applications**

- CAD, RMS, NLETS
- FirstNet applications (e.g., AVL)
- Syndicated applications
- Currently used Agency applications

#### Services

- · Records management
- Data storage
- Audio storage
- Database inquiries



#### Capabilities

- Network monitoring and status
- Integrated solution and services
- Priority
- Hardened and secure
- Provisioning



## FirstNet and State Consultation



## FirstNet Consultation with State

 The single officer or governmental body is expected to consult with FirstNet on several policies, including:

Construction of a Core and RAN build out

**Placement of towers** 

Coverage areas of the network

Adequacy of hardening, security, reliability, and resiliency requirements

**Assignment of priority to local users** 

Assignment of priority and selection of secondary users

Training needs of local users

SLIGP funding is intended to support State consultation



## **SLIGP** Activities

- Governance: Establish or enhance a governance structure to consult with FirstNet;
- Representation: Ensure local and tribal representation when the State is consulting with FirstNet;
- Education: Conduct education and outreach for all relevant stakeholders that will be involved in the PSBN;
- Users: Identify potential public safety users for the PSBN;
- MOU: Develop a standard Memorandum of Agreement appropriate for the State to facilitate the possible sharing of infrastructure with FirstNet;
- Staffing: Develop staffing plans to involve local and tribal stakeholders in a future data collection in consultation with FirstNet; and
- SCIP: Prepare a comprehensive plan as part of the Statewide Communications
  Interoperability Plan (SCIP), or a plan complementary and similar to the SCIP,
  describing the public safety needs that the grantee expects FirstNet to address, plus
  relevant milestones.
- Infrastructure Data Collection (Phase 2) Maximize use of existing public/private assets to reduce cost and speed deployment.



## Wide Range of Stakeholder Consultation

State Consultation (State POC / SLIGP)

- State
- Local
- Tribal
- Regional
- Rural
- Metropolitan

State Plan

Governor Decision

Federal Input (ECPC)

- Federal Responders
- Federal Infrastructure Owners
- Industry Input (RFP / Partnering)
- NGOs
- Utilities
- Commercial

- Users
- Coverage
- Assets



## **Overview of Consultation Process**

- Consultation is an active process, not a single event. FirstNet will collaborate and partner with stakeholders in a meaningful consultation process.
- FirstNet will communicate the consultation process and necessary roles and responsibilities. It will be clear to the stakeholders what the process is and what the expectations are for those involved.
- Consultation will focus only on critical information and data.
   FirstNet will focus on gathering only absolutely necessary data to help build the network.
- Plan development will be iterative. Stakeholders and FirstNet will have the opportunity to refine information and improve drafts.
- Consultation culminates with the creation of the State Plan. State
  Plans will be created with the information gathered during the
  consultation process.

Together, Stakeholders and FirstNet will have engaged in a process that provides meaningful and thorough information for the State Plans.



## **Initial State Consultation**



Initial Consultation
Package
To The State

SPOC Confirmation From The State Analysis, Clarifications & Planning Joint Effort

Initial
Consultation
Joint Effort

- FirstNet initial consultation letter sent to the SPOCs
- Enclosed checklists explained
- Further instructions for follow up provided
- Online meeting with all SPOCs held for any questions and clarifications

- Readiness
   confirmation letter
   sent by SPOC to
   FirstNet
- •Checklist items returned
- State continues to gather information necessary prior to meeting

- •56 packages reviewed by FirstNet on a rolling basis
- •Initial consultation agenda is sent and meeting is planned
- Meeting held within each state/territory
- Open dialogbetween FirstNetand the state
- Materials presented and reviewed
- •Follow-up activities planned

Initial state consultation will cover a number of items to help FirstNet and the states begin the exchange of information, which will ultimately lead to the development of a state plan.

# **Draft Initial Consultation Meeting**

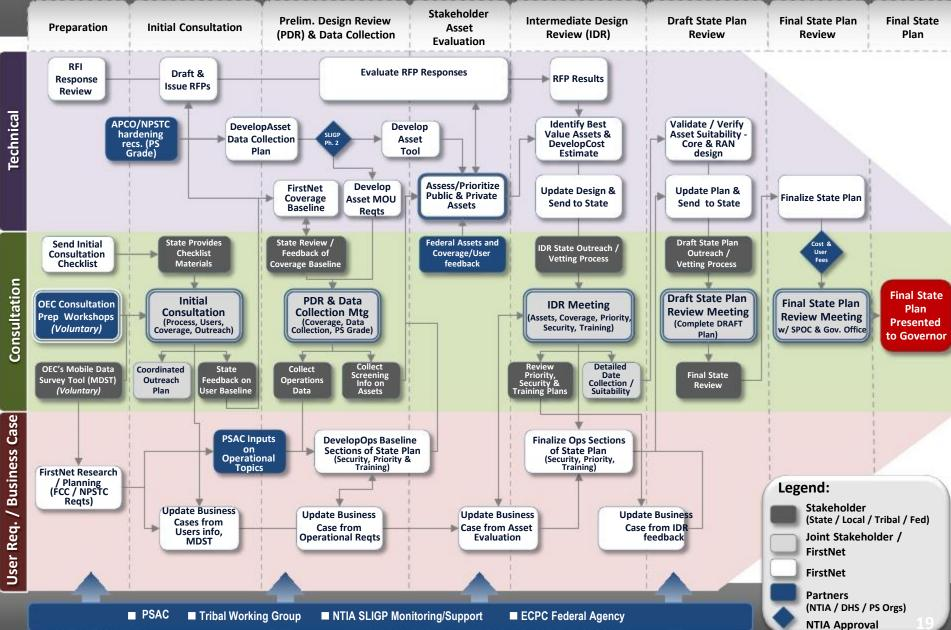


# Agenda

Topic	Description				
State or Territory Update	r r	i	ff	ff	
FirstNetUpdate	R r i	r		i	
Consultation Process	i		r . i	ff .l r	
Roles and Responsibilities	r I i		ff	. fff	k
Eligible Users		ff	r	i	
Coverage	R ff	ff		i r	i l
Joint Outreach Planning	ff i	ff	rr r	ifff i i i	
Next Steps	k	i r	. r ff i	ff i	

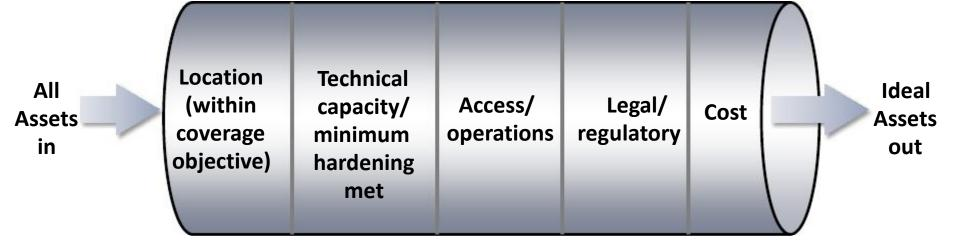
## Preliminary Consultation and State Plan Process President





# Asset Identification & Selection (Aligned with SLIGP Phase 2)





## **Final State Plan**



## Key Steps

- Document proposed coverage and associated cost
- Supply projected funding level
- Provide final review with state's SPOC / governing body
- Submit to the Governor

## Guiding Principles

- Address areas of consultation required by law
- Ensure public safety stakeholders have robust involvement before state plan is presented to the Governor

## State Plan Requirements

- Completion of the RFP process
- Details of proposed build-out in the state
- Funding level for the state



## State Participation Opt In/Out Option

- FirstNet will initially provide a plan/RFP to States including their proposed allocation of network construction funding.
- Within 90 days, each State can decide if they want to participate in the NPSBN deployment, or they can opt out and build out their own individual State network.
- States opting out have 6 months to submit a plan to the FCC to show that they are interoperable with the nationwide network.
- State Plans must demonstrate:

Technical and fiscal capability to operate the State radio access network
Ability to maintain ongoing interoperability with the nationwide network
Capacity to complete the project within specified comparable FirstNet timelines
Cost-effectiveness

Comparable security, coverage, and quality of service to that of FirstNet

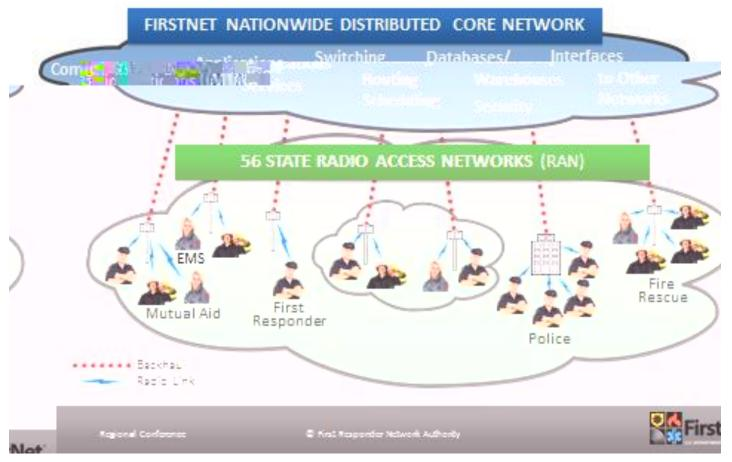
- If FCC approves the plan, the State may apply to the NTIA for a construction grant and lease spectrum capacity from FirstNet.
- If FCC disapproves the plan, the FirstNet plan will move forward in the State.



## FirstNet Vision

NETWORK

#### FirstNet: Nationwide Core and Local Radio Access Networks





## **Nevada Coverage Objectives**



## Coverable Objectives Introduction

#### Objective:

help states with a starting point of data that can be considered when establishing coverage objectives for FirstNet

- OEC has gathered a variety of nationwide data from several sources to establish a baseline
- OEC has coordinated our baseline with FirstNet to ensure it's a reasonable starting point
- States/Territories can then tailor it to unique Public Safety operational needs





## Guidelines

#### Focus on coverage....not infrastructure

The goal is to define and prioritize operational coverage needs

RAN site selection, backhaul, hardening requirements, etc. are for a later discussion

These site selection factors will be addressed through SLIGP funding

### This is a starting point....nothing is final

The maps provided by OEC are to help States identify its <u>own coverage objectives</u>
Many coverage factors/approaches that the State develops can/will adjust
throughout the consultation process

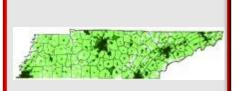
### LTE is a mobile data solution first....mission critical voice is yet to come

NPSBN will initially support mission critical data and (potentially) supplementary voice

System will not replace need for land mobile radio systems (based on current technology)



## Focus on Coverage



## **Coverage**

- Where is reliable Coverage needed?
- For what level/ device types?
- Using what potential methods?






## **Capacity**

- How many total users?
- What is their operational area?
- What type of applications do they use?





## **RAN Design**

- Estimated number of sites
- Initial cost estimate
- Parameters for asset data collection

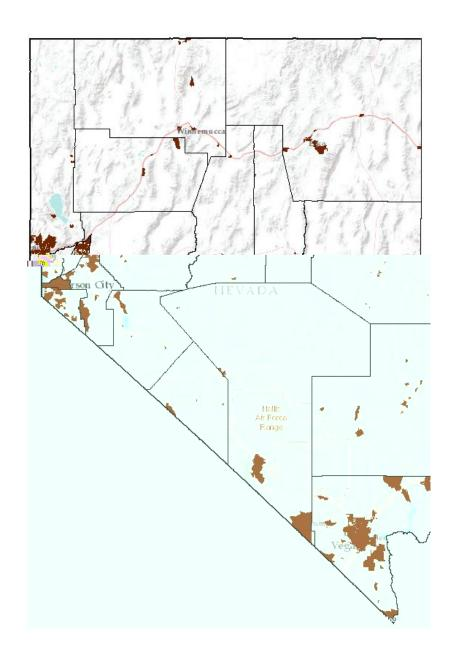


## **Boundaries**

State

Counties

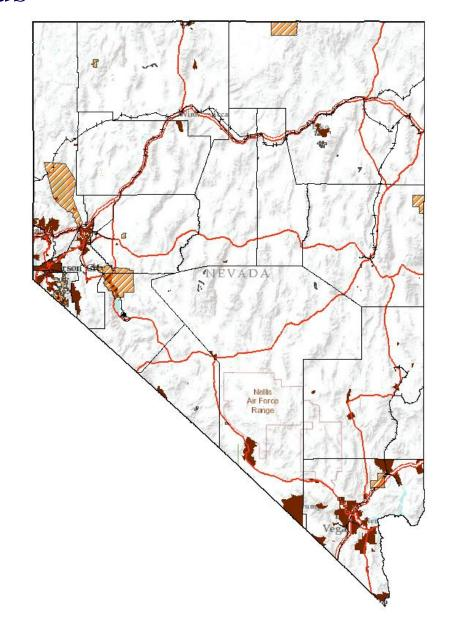
Census Designated Places





## **Boundaries & Roads**







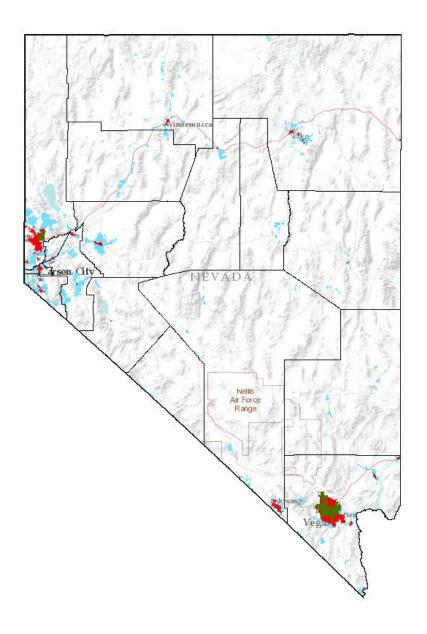
# **Population Density**

#### **Population Density**

Population Density 2,500+ ppsqmi

Urban Areas & Clusters (1,000+ ppsqmi)

Population Density 5+ ppsqmi





# Translating Data to Coverage Levels



## Coverage Objective Levels

- Coverage objective levels (inbuilding, handheld, vehicle, etc.) does not mean that coverage will only be provided at that level
- It means that level of coverage will be provided <u>reliably</u> and at a minimum data rate
- A lower reliability and/or minimum data rate would result in greater coverage from the same site
- Service could extend beyond this but at a lower data rate

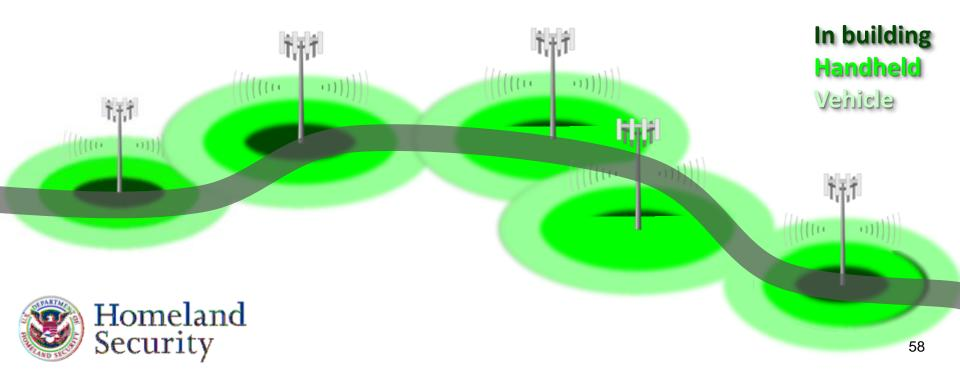




# Coverage Objective vs. Coverage Map

- Coverage objectives identify the State's coverage goals
- Coverage maps show predicted coverage for the network build out
- Once the towers are selected to satisfy the coverage objectives, the resulting coverage map may yield greater coverage.

Highway example: The coverage objective is to provide mobile coverage on the highway. The resulting coverage will be much greater.



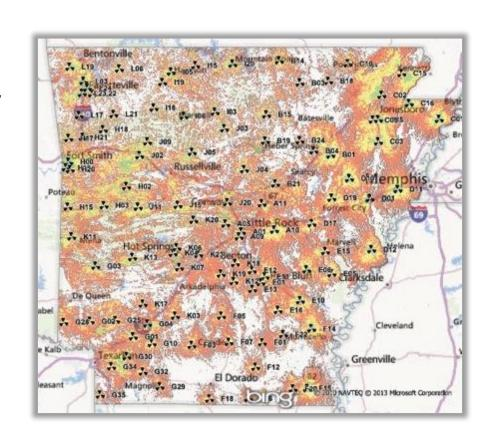
## LTE Coverage Varying Levels of Performance

- Performance can vary greatly based on signal strength
- Stronger signal results in higher throughput

Shown by different colors surrounding each site

System will adjust automatically

 Thus coverage is defined by throughput thresholds

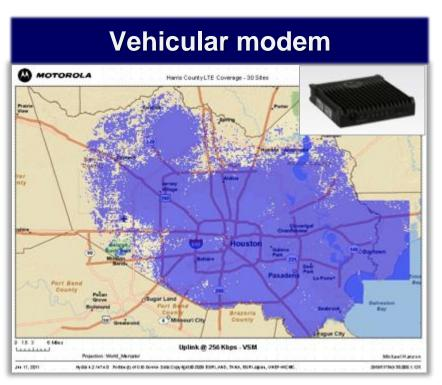


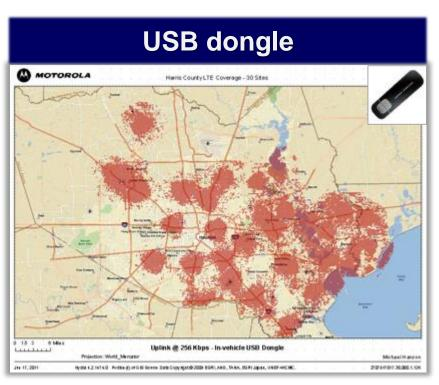
Example plot from old coverage prediction provided simply to illustrate point



## LTE Coverage: Device Type Comparison

 Like portable vs. mobile LMR radios, different LTE device types will have different performances





Example plots from old coverage predictions provided simply for comparison purposes.



## **OEC** Baseline

The following is OEC's proposed approach to coverage levels, NOT FirstNet's requirements.

**In-Building Handheld Coverage:** Coverage provided to a handheld device through minimum one wall

 OEC Starting Point – Urban Areas and Clusters (1,000 people per square mile) as defined by US Census

<u>Handheld / Partial In-Building Coverage</u>: Coverage provided to a device outdoors or "on the street" including some in-building coverage

 OEC Starting Point – Outside of Urban Areas and Clusters, Census Designated Places (CDPs) with more than 500 people

<u>Vehicular Modem / Partial Handheld Coverage:</u> Vehicle-based user equipment, as well as some handheld coverage

• *OEC Starting Point* – Interstates, major U.S. highways and non-CDP areas with more than 5 people per square mile (using census blocks)

<u>Satellite / Deployable Coverage:</u> Outside of fixed terrestrial coverage; mobile or satellite connectivity only

• OEC Starting Point - All areas with less than 5 people per square mile

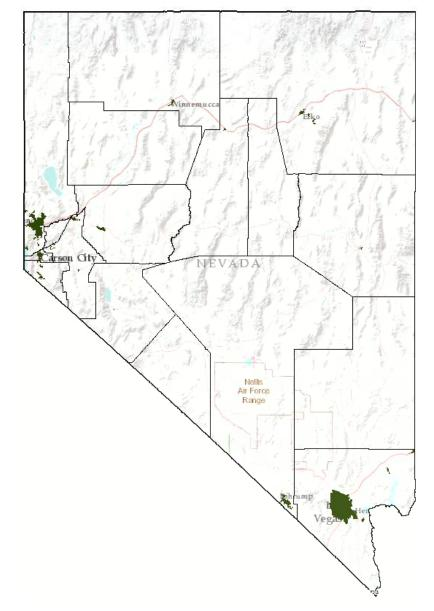


## In-Building Coverage

#### **OEC Starting Point**

Urban Areas and Clusters (1,000 people per square mile) as defined by US Census Bureau

In-Building



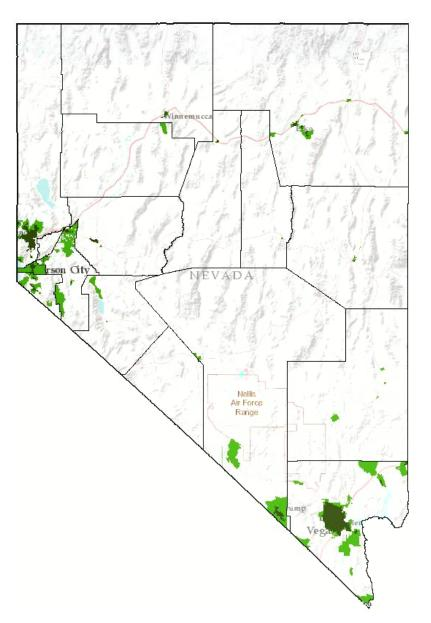


## Handheld Coverage

#### **OEC Starting Point**

Outside of Urban Areas and Clusters, Census Designated Places (CDPs) with more than 500 people

- In-Building
- Handheld/Partial In-Building





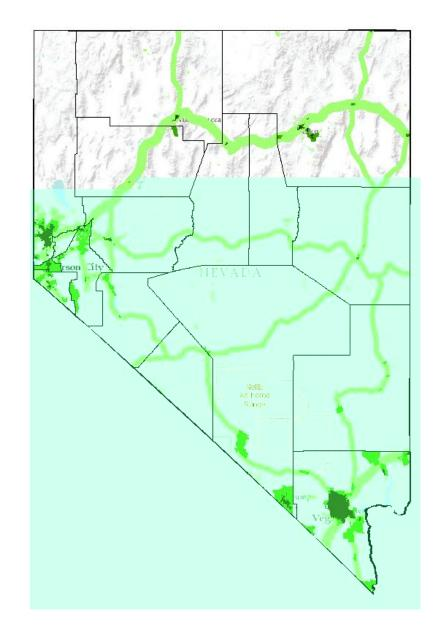
## All Coverage

#### **OEC Starting Point**

Interstates, major U.S. highways and non-CDP areas with more than 5 people per square mile (using census blocks)

All other areas would use Satellite/ Deployable coverage.

- In-Building
- Handheld/Partial In-Building
- Vehicular Modem/
  Partial handheld
- Satellite/Deployable





# Adjusting the Baseline Based on Public Safety's Need



## **Tribal Lands**

State

Counties

Federally-Recognized Tribes

USA Railroads

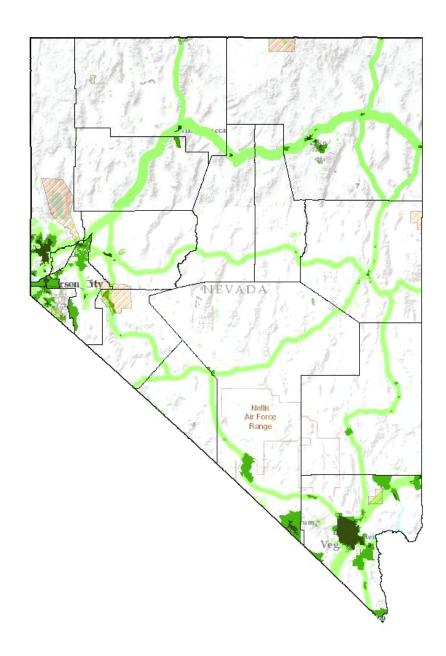
USA Major Rivers

Census Designated Places

National Highway Network

Interstate

---- US Highway





## **Boundaries and Roads**

State

Counties

Federally-Recognized Tribes

---- USA Railroads

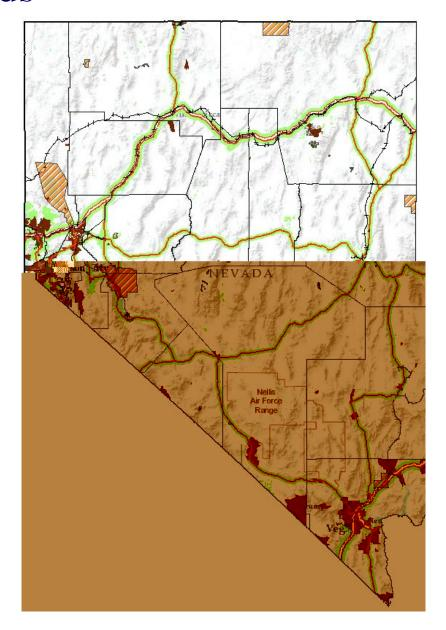
USA Major Rivers

Census Designated Places

**National Highway Network** 

Interstate

---- US Highway

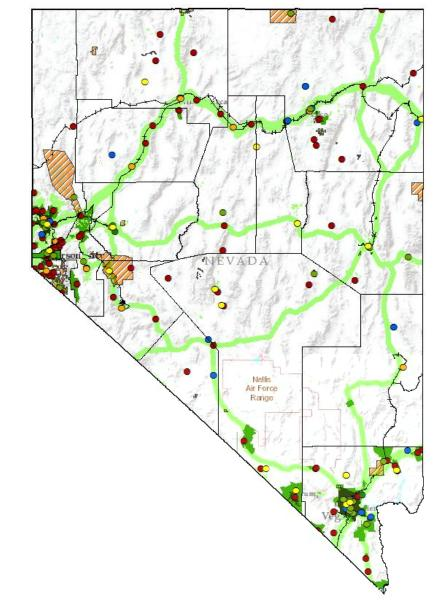


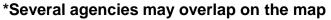


# Agencies

#### **Agencies**

- EMS Departments
- Federal
- Military
- Emergency Management
- Law Enforcement
- Fire Departments



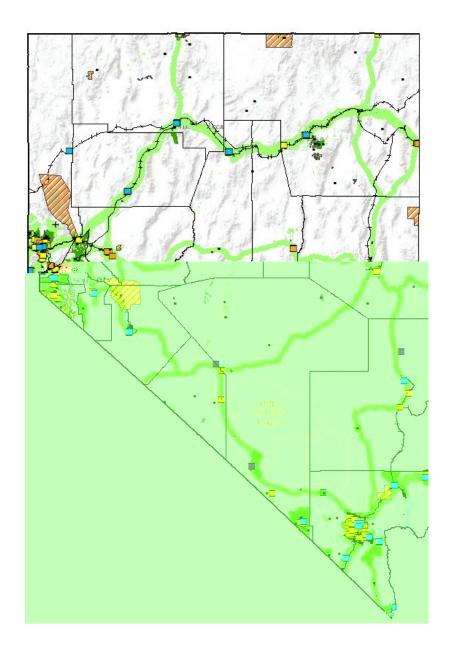




## **Facilities**

#### **Facilities**

- Major State Government Building
- Court Houses
- Prison Areas
- Corrections
- Airport
  - + Airports
  - Local Emergency Operations Centers
  - State Emergency Operation Centers
  - Urgent Care Facilities
  - Hospitals
  - PSAP
  - Schools
  - ± Ports
  - Amtrak Stations
  - Air National Guard (ANG) Sites
- Army National Guard (ARNG) Installations
- Canada and Mexico Border Crossings

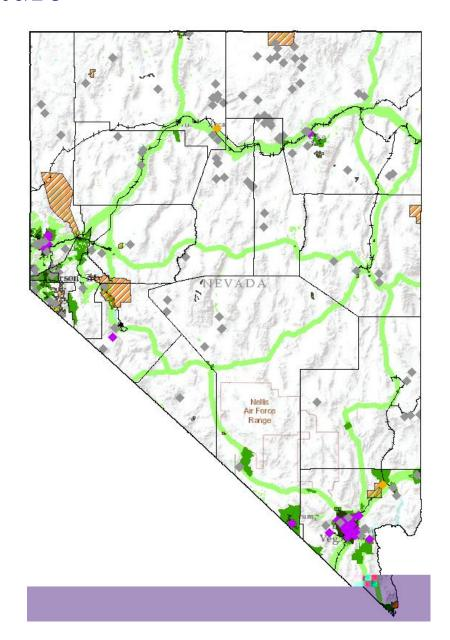




## Critical Infrastructure

#### Critical Infrastructure

- Manufacturing
- Hazardous Materials Routes
- Energy
- Nuclear Plants
- Dams
- Public Venues





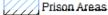
## Agencies / Facilities / Critical Infrastructure

#### Agencies

- EMS Departments
- Federal
- Military
- Emergency Management
- Law Enforcement
- Fire Departments

#### **Facilities**

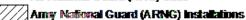
- Major State Government Building
- Court Houses



■ Corrections



- Airports
- Local Emergency Operations Centers
- State Emergency Operation Centers
- Urgent Care Facilities
- Hospitals
- PSAP
- Schools
- Amtrak Stations
- Air National Guard (ANG) Sites

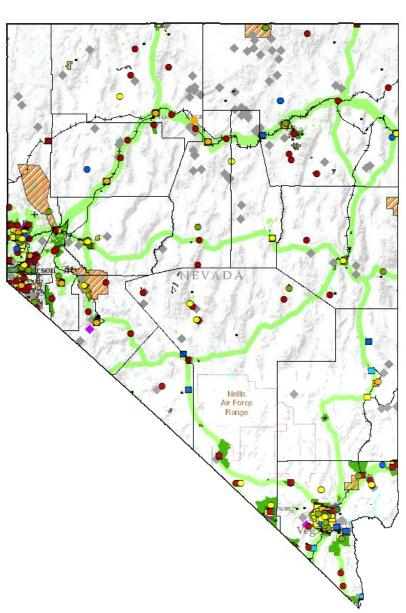


Canada and Mexico Border Crossings

#### Critical Infrastructure

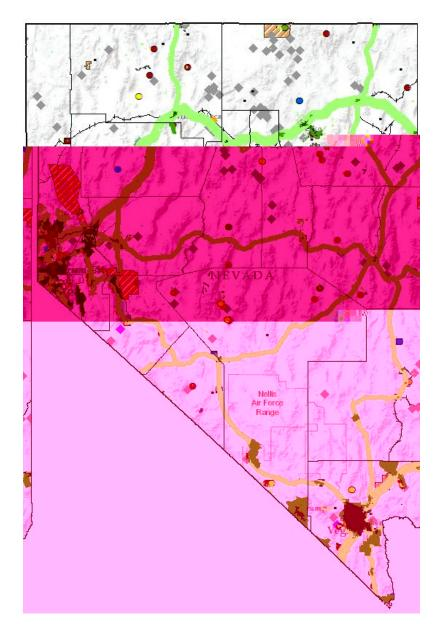
- Manufacturing
- Hazardous Materials Routes
- **♦** Energy
- Nuclear Plants
- Dams
- Public Venues





## All Coverage Levels

- In-Building
- Handheld/Partial In-Building
- Vehicular Modem/
  Partial handheld
- Satellite/Deployable



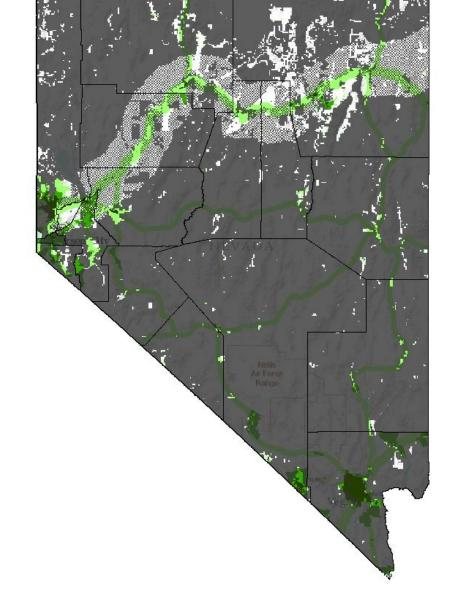


# Coverage with Federal Overlay

This map shows the proposed coverage levels with the Federal Lands in the State.

How do Federal Lands affect the State's Coverage Objectives?

- In-Building
- Handheld/Partial In-Building
- Vehicular Modem/
  Partial handheld
- Satellite/Deployable

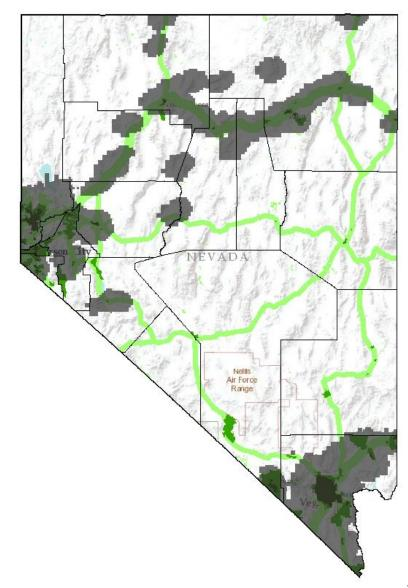




# Coverage with LTE Overlay

This map illustrates advertised Commercial LTE coverage. Providers include: AT&T, Verizon, Sprint, and T-Mobile.

- In-Building
- Handheld/Partial In-Building
- Vehicular Modem/
  Partial handheld
- Satellite/Deployable

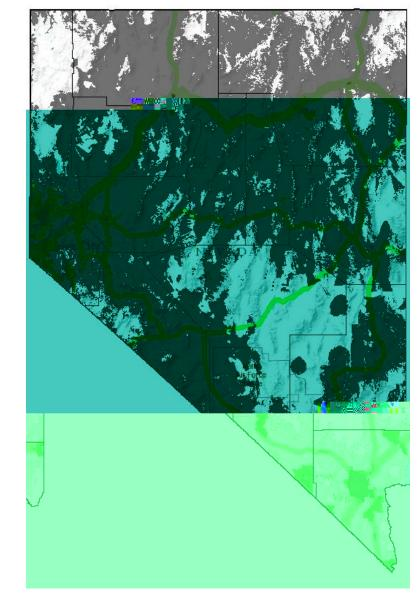




#### Commercial Provider Overlay

This is a map of advertised
Commercial 2G, 3G, and 4G service.
Providers include:
AT&T, Verizon,
Sprint, T-Mobile, U.S.
Cellular, and other regional carriers.

- In-Building
- Handheld/Partial In-Building
- Vehicular Modem/
  Partial handheld
- Satellite/Deployable





#### Nevada Baseline

What are the State's objectives for each of the following coverage levels?

<u>In-Building Handheld Coverage</u>: Coverage provided to a handheld device through minimum one wall

Buildings where data communications is critical, schools, critical infrastructure, and public venues. GIS and CAD data may be helpful in identifying this requirement.

<u>Handheld / Partial In-Building Coverage</u>: Coverage provided to a device outdoors or "on the street" including some in-building coverage

Areas where personnel will be using a portable device such as public venues, buildings and other facilities in suburban and rural areas. GIS and CAD data may be helpful in identifying this requirement.

<u>Vehicular Modem / Partial Handheld Coverage:</u> Vehicle-based user equipment, as well as some handheld coverage

Rural areas of the State, evacuation routes, and special events.

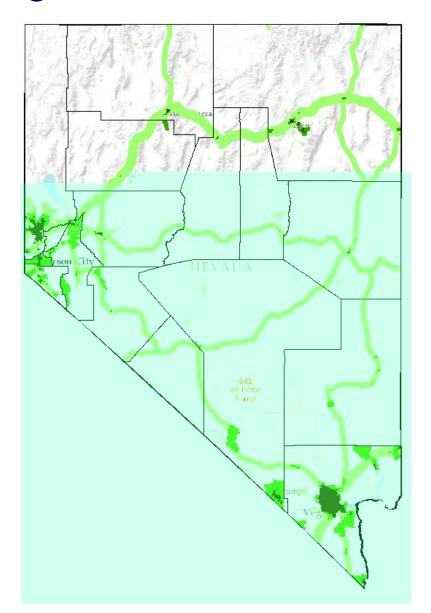
<u>Satellite / Deployable Coverage:</u> Outside of fixed terrestrial coverage, deployable, or satellite connectivity only

Areas where there is currently minimal or no commercial coverage, and special events.

# Example of Coverage Deliverable to FirstNet

Deliverable to
FirstNet: GIS file
broken down into the
4 coverage areas

- In-Building
- Handheld/Partial In-Building
- Vehicular Modem/
  Partial handheld
- Satellite/Deployable

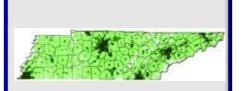




# **Identifying Users**



#### Focus on Users



#### **Coverage**

- Where is reliable Coverage needed?
- For what level/ device types?
- Using what potential methods?





#### **Capacity**

- How many total users?
- What is their operational area?
- What type of applications do they use?





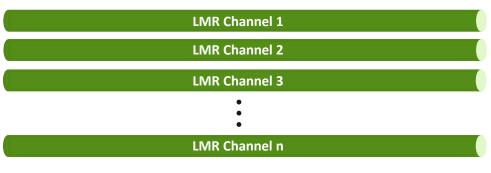
#### **RAN Design**

- Estimated number of sites
- Initial cost estimate
- Parameters for asset data collection



#### LMR vs. LTE Capacity





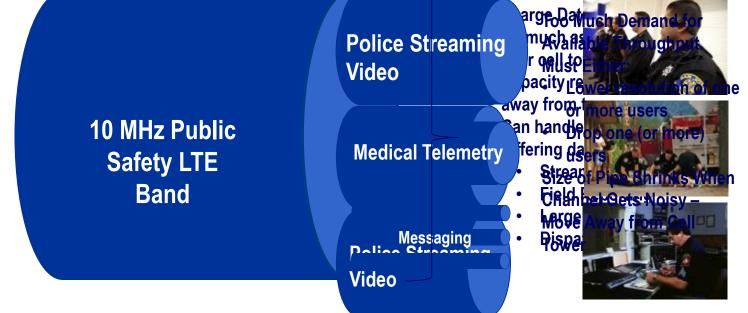






Each channel supports a conversation




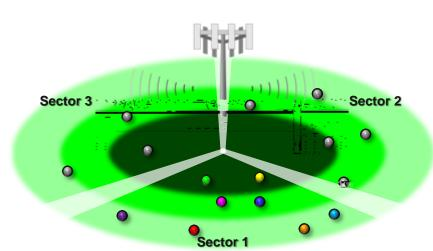


# LMR vs. LTE Capacity, cont.

#### • LTE

All sites (sectors) operate on same frequency thus overlapping coverage needs to be minimized "Channels" (slots) managed dynamically at each site Bandwidth determined by need and availability Number of users at a site can impact coverage





#### LMR

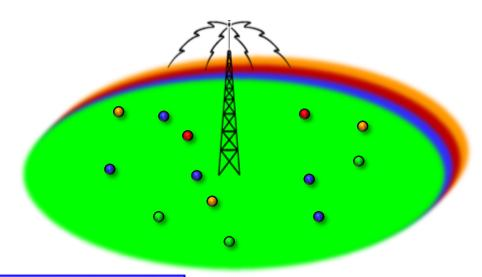
Channels pre-configured per site

Overlapping coverage using different frequency

Fixed bandwidth / throughput per channel

Users on one channel don't impact others



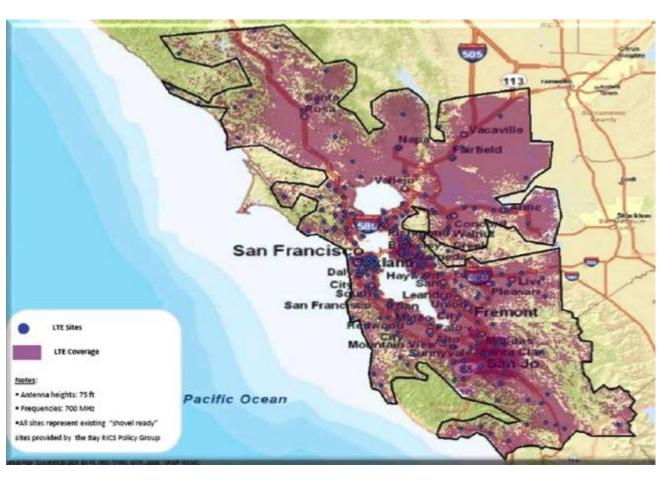




Modeling to predict performance is not easy and difficult to compare

#### LTE Site Density

- There will be a significant number of sites required to provide the network capacity in metro areas
- BayRICs Example shows high site density in San Francisco and Oakland area

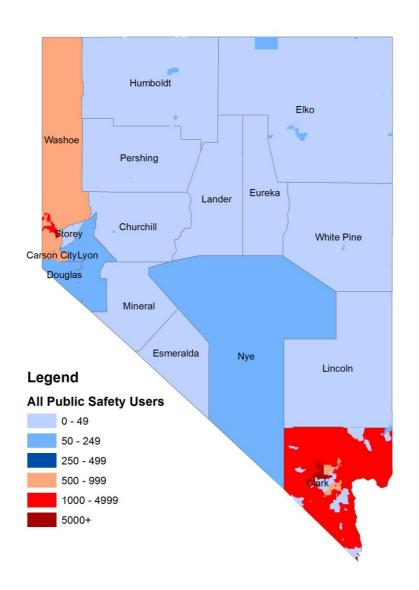


**Source: APCO Broadband Summit presentation** 



#### Public Safety Population (Sworn Personnel)

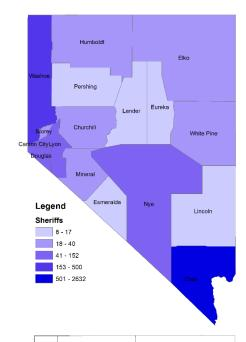
Agency Type	Total Agencies	Total Sworn	
Police (Local Law Enforcement)	14	4,072	
Sheriff (County Law Enforcement)	18	3,864	
State Police (State Law Enforcement)	1	417	
Fire Departments (All/Most Career)	29	2,276	
Fire Departments (All/Most Volunteer)	84	1459	
Emergency Medical Services (partial)	18	1009	
TOTAL	163	13,097	



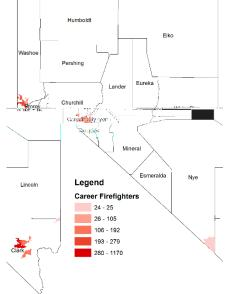


# Public Safety Users

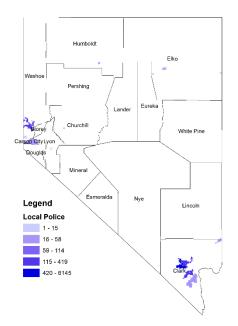




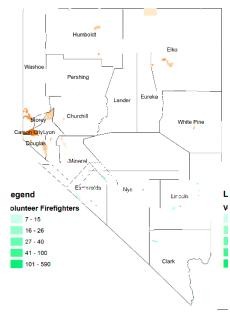
#### Career Firefighters



#### **Local Police**



Volunteer Firefighters



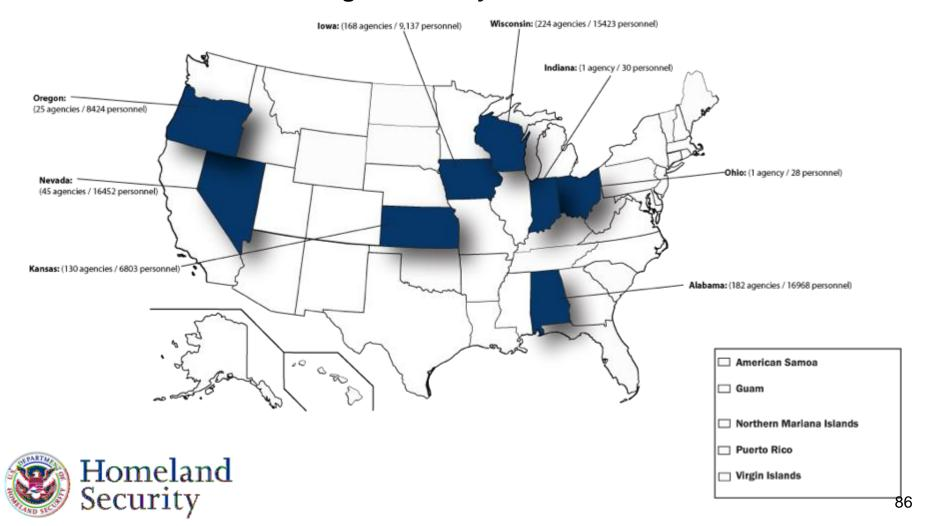
# Summary Table of Users

Sources: CASM, DOJ, FEMA and Commercial

Agency Type / Discipline	Agency Count	# of Personnel	# of Devices (non-LMR)
Emergency Medical Services (EMS)			
Fire Services (Career and Volunteer)			
Law Enforcement (Municipal Police, State Police, Highway Patrol, etc.)			
Courts, Corrections and Security			
Education Establishments			
Emergency Management			
Facilities and Land Management			
Highway and DOT			
Hospitals and Medical Facilities			
Military/National Guard			
National Security/Intelligence			
Public Administration and Support Services			
Public Health			
Public Safety Communications			
Specialized Law Enforcement (Intelligence, Dignitary Protection, etc.)			
Transportation Operations (Air, Pipeline, Rail, Sea, Waterway)			
Utilities (Electricity, Gas, Water, Telecom and Sewer)			
Other			
TOTAL			



- 8 States Represented
- 776 Survey Responses
- 73,265 Agency Personnel Responses
- Collection Period from Aug 2012 May 2013



# Public Safety Tools Website

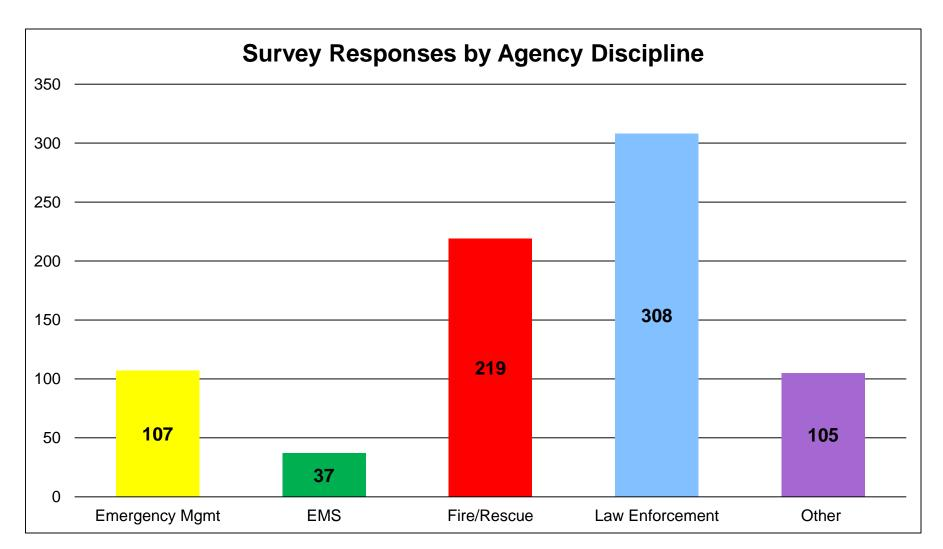




# **MDST** Example Questions

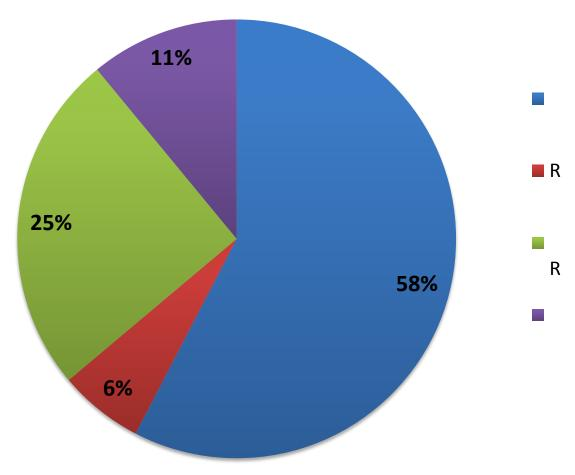
- 1. Agency Info: Name, Discipline, Location, Contact info
- 2. Commercial Systems: Provider, Cost, Devices, Contracts
- 3. Private Systems: Provider, Cost, Radios
- 4. Wireless Services: Barriers, Personal Use, Coverage
- 5. NPSBN Info: Awareness, Applications, Potential Assets, MOAs
- 6. LMR: Radio counts, cost, end of life



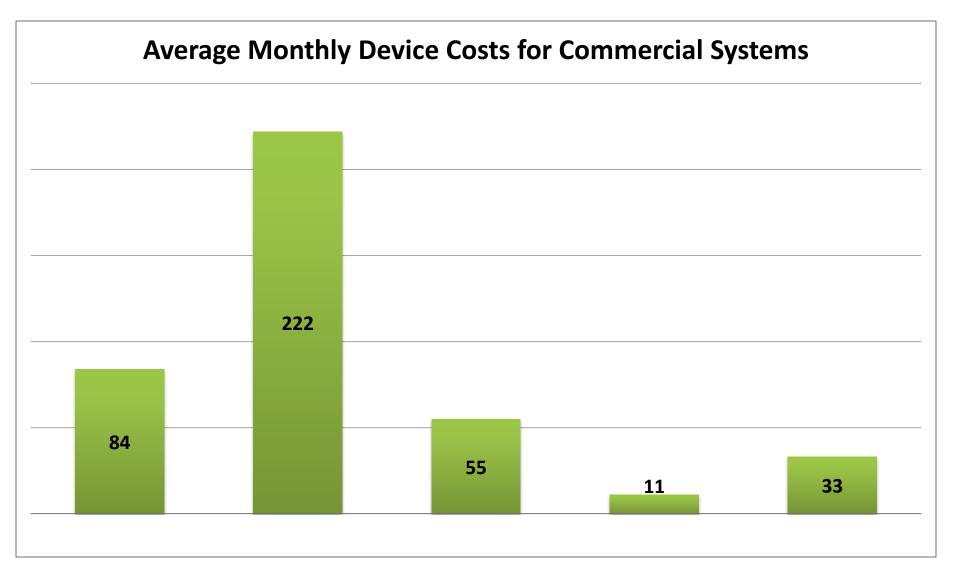




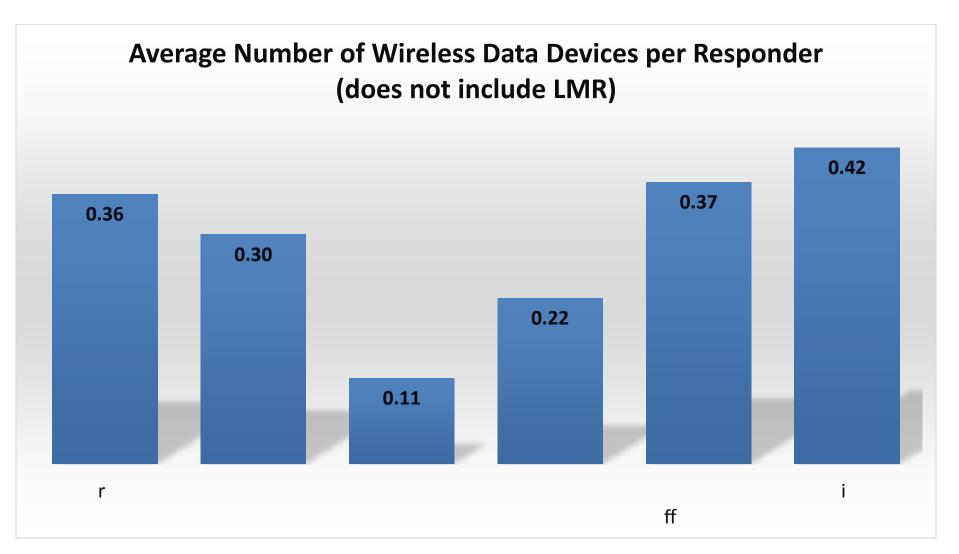
#### **Wireless Data Systems (All Agencies)**





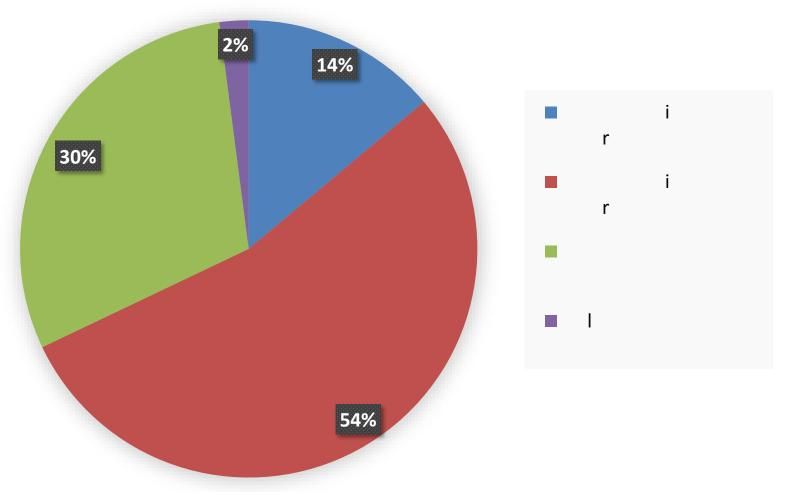




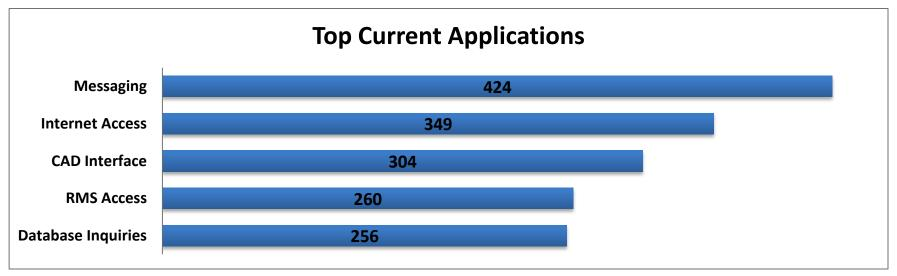


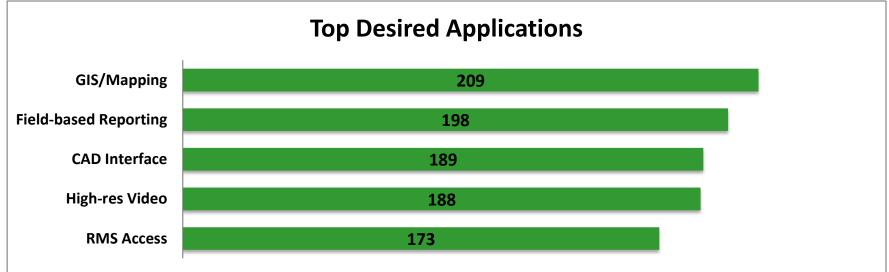


#### **Use of Personal Devices (All Agencies)**



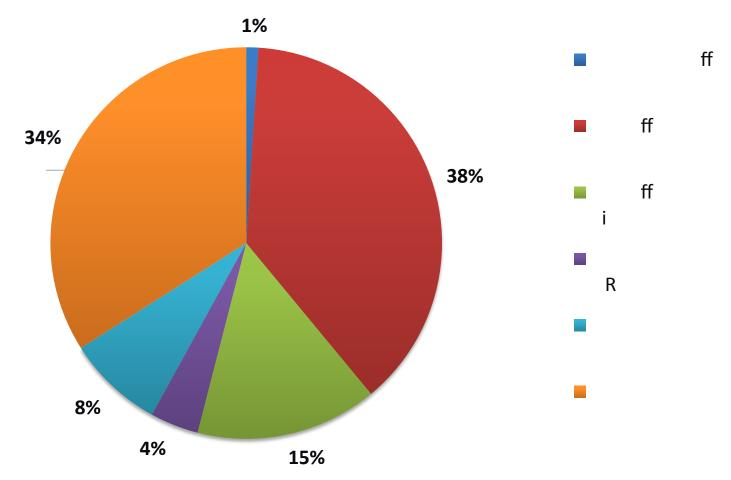








#### Cost as a Factor in Decision to Migrate to NPSBN





#### Workshop Summary

- State should develop an understanding of their operational user requirements to be communicated to FirstNet
  - Coverage
  - Users (Capacity)
- <u>FirstNet</u> will develop a system design based on these needs which will be refined through consultation.
- Focus outreach on the near-term needs of consultation
- OEC and tools available to public safety agencies

**Coverage and User Information** 

**Mobile Data Survey Tool** 

**Broadband Resources** 





# Homeland Security

